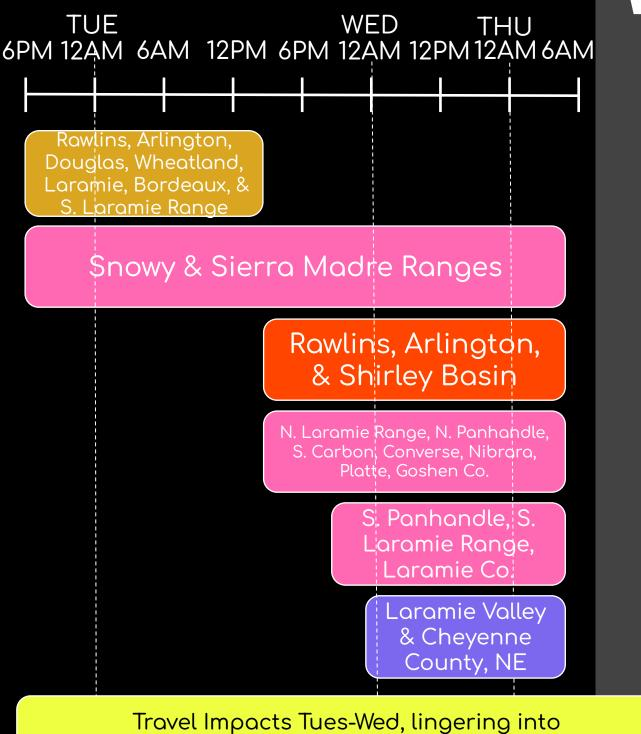
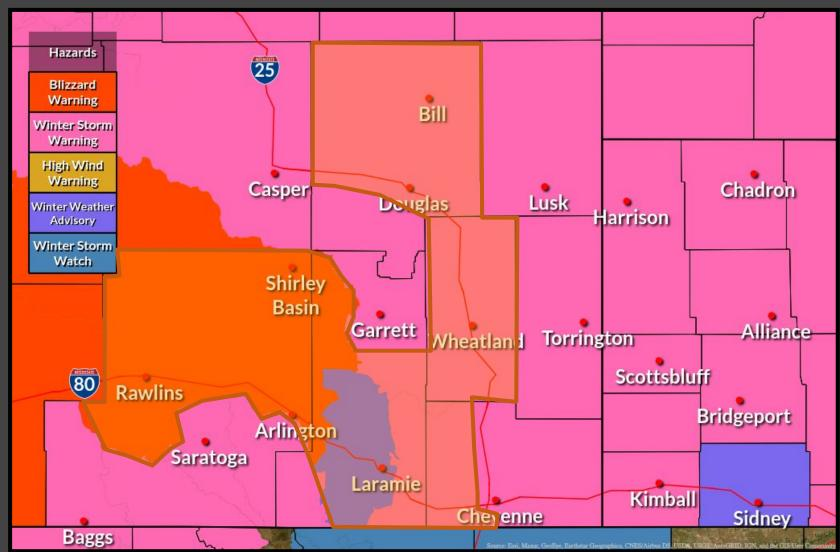
# Hazards Timeline:



Thursday into Friday

# WIDESPREAD SNOWFALL



Areas of blowing snow causing blizzard conditions likely Tuesday night through Wednesday. Heavy snow could significantly reduce visibility.



NATIONAL WEATHER SERVICE CHEYENNE 🎉 WYOMING



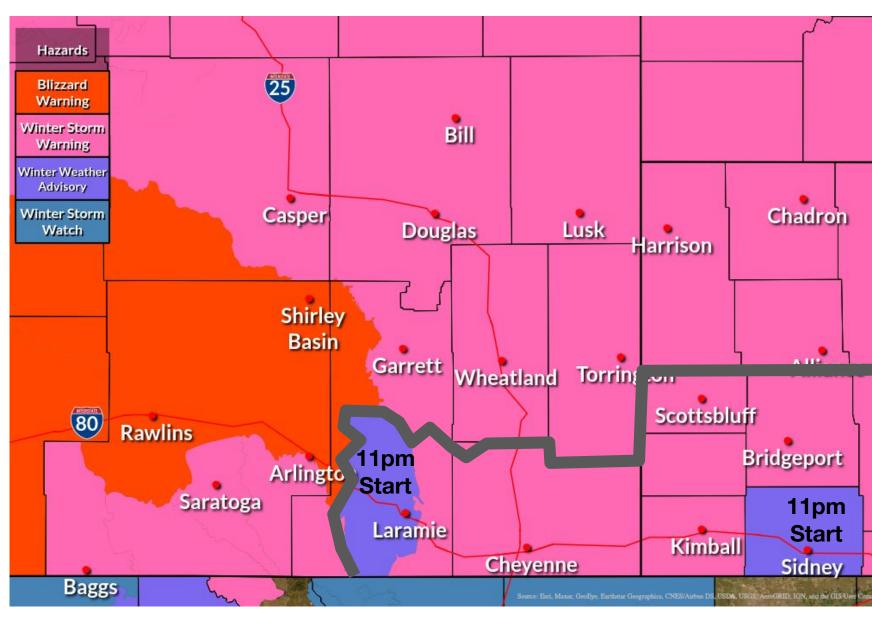


# Impactful Winter Storm

**Tuesday Afternoon through Wednesday Night** 

## **Key Messages**

- → Blizzard Warnings: 2PM Tuesday 5AM Thursday
  - Winds of 30-50mph, whiteout conditions, extremely low visibility, moderate to heavy snow -> transitioning to more blowing snow Wednesday night to Thursday morning, Significant drifting impacts likely,
  - Snow totals of 12"-18" locally could be 18"-24"
- → Winter Storm Warnings: SE Wyoming & NE Panhandle starting 2pm north and 8pm south through 5am Thursday.
  - Snow accumulations of 6 to 12 inches, locally higher, for the Converse, Niobrara, Platte, Goshen, Sioux, Dawes, and Box Butte Counties.
  - Snow accumulations of 4 to 8 inches for Laramie, Scotts Bluff,  $\bullet$ Banner, and Kimball Counties, the S. Laramie Range, the Saratoga Valley, and southwest Carbon County.
  - Wind gusts up to 45 MPH could create areas of blowing snow and reduced visibility - drifting impacts likely.
- → Winter Weather Advisories: 11PM Tuesday to 5AM Thursday in effect for the Laramie Valley and Chevenne County.
  - 2 to 6 inches of snow for the Laramie Valley, Wyoming.
  - 3 to 5 inches of snow for Cheyenne County, Nebraska.
  - Wind gusts up to 45 MPH could create areas of blowing snow and reduced visibility and drifting.





#### February 21, 2023 11:50 AM



# **High Winds Continue**

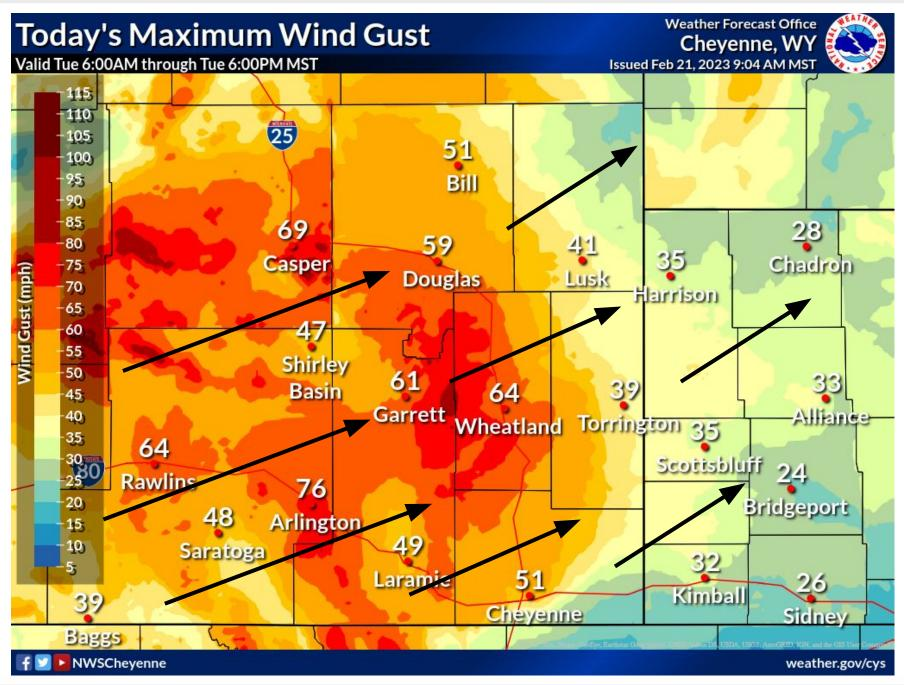
Max Wind Gusts Through Tuesday Afternoon

## **Details**

- → High Wind Warnings remain in effect for most of southeast Wyoming.
  - Warnings for portions of Carbon County and the wind prones of Arlington/Elk Mountain, Bordeaux, S. Laramie Range & Foothills go through 2 PM Tuesday.



High blowover risk for light or high profile vehicles due to strong crosswinds.

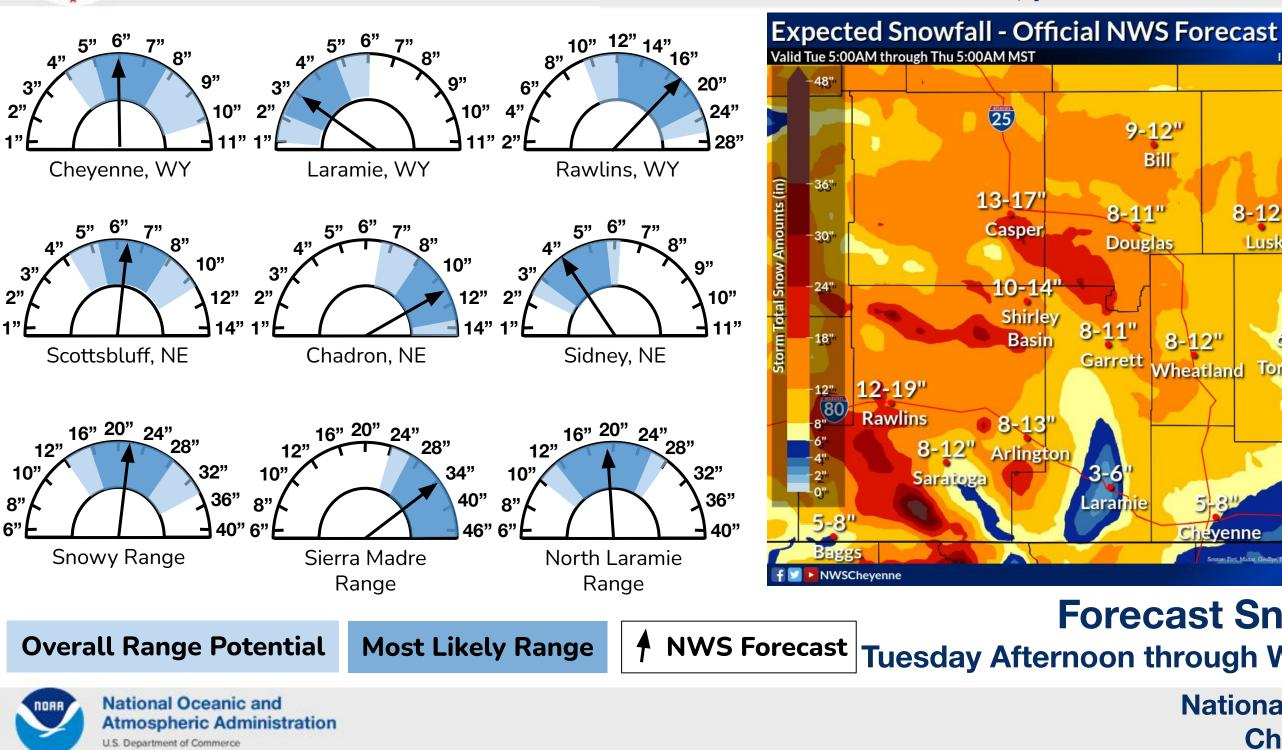




### February 21, 2023 11:50 AM

# **Preliminary Forecast Snowfall**

Snow forecast will continue to fluctuate over the next 24 hours, please check the latest forecast!



9-12"

Bill

8-11"

Douglas

8-1

Garrett

3-6

Laran

25

13-17

Casper

10 - 14

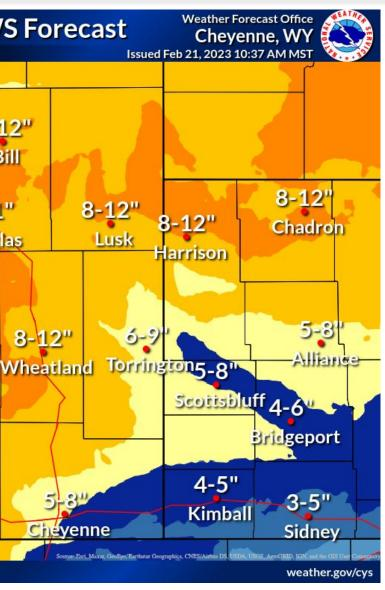
Shirley

Basin

8-13

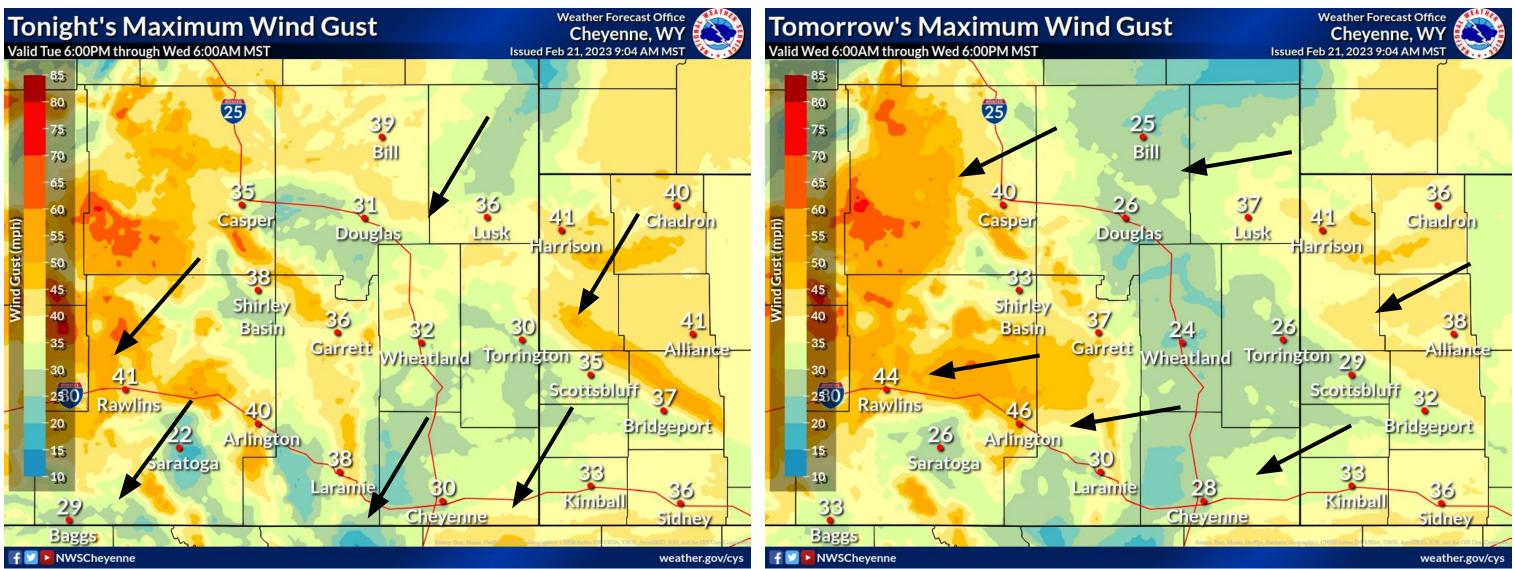
Arlington

### February 21, 2023 11:50 AM



## **Forecast Snowfall Totals Tuesday Afternoon through Wednesday Night**

#### **Strong Winds Continue Wednesday Blowing Snow, Drifting, & Low Visibility Expected** Weather Forecast Office **Tomorrow's Maximum Wind Gust** Chevenne, WY Issued Feb 21, 2023 9:04 AM MST Valid Wed 6:00AM through Wed 6:00PM MST 80 -80) 25 25 7/5 75



Strong NE/E winds will continue during snowfall Wednesday. 25 to 45 mph wind gusts expected during and after snowfall - resulting in whiteout extremely poor visibility, blowing snow, and drifting impacts.



### February 21, 2023 11:50 AM

Wyoming Impact Timeline

#### **Tuesday Night Through Thursday Morning**

|            | Tue, Feb 21 - 6 PM | Wed, Feb 22 - 12 AM    | Wed, Feb 22 - 6 AM            | Wed, Feb 22 - 12 PM    | Wed, Feb 22 - 6 PM           | Thu, Feb 23 - 12 AM | Thu, Feb 23 - 6 AM          |
|------------|--------------------|------------------------|-------------------------------|------------------------|------------------------------|---------------------|-----------------------------|
| Cheyenne   |                    |                        | Moderate Snow<br>Blowing Snow |                        | Lighter Snow<br>Blowing Snow | Snow Ending         | Lingering Travel<br>Impacts |
| Laramie    |                    |                        |                               |                        |                              | Snow Ending         | Lingering Travel<br>Impacts |
| Rawlins    | Snow Starting      | Impacts<br>Ramping up! | Blizzard<br>Conditions        | Blizzard<br>Conditions | Lighter Snow<br>Blowing Snow | Snow Ending         | Lingering Travel<br>Impacts |
| Wheatland  |                    |                        | Heavy Snow<br>Blowing Snow    |                        | Lighter Snow<br>Blowing Snow | Snow Ending         | Lingering Travel<br>Impacts |
| Douglas    | Snow Starting      |                        | Heavy Snow<br>Blowing Snow    |                        | Lighter Snow<br>Blowing Snow | Snow Ending         | Lingering Travel<br>Impacts |
| Lusk       |                    |                        | Heavy Snow<br>Blowing Snow    |                        | Lighter Snow<br>Blowing Snow | Snow Ending         | Lingering Travel<br>Impacts |
| Torrington |                    |                        | Moderate Snow<br>Blowing Snow |                        | Lighter Snow<br>Blowing Snow | Snow Ending         | Lingering Travel<br>Impacts |



### February 21, 2023 11:50 AM

This outlook depicts timing and magnitude of potential impacts to local travel and infrastructure from snowfall rates and/or amounts, blowing snow, ice, and cold temperatures.

Potential aggravating factors such as time of day, pre-existing conditions, and holiday travel periods are also taken into consideration.

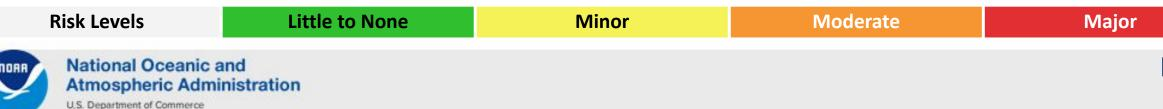
Extreme



# Nebraska Impact Timeline

#### **Tuesday Night Through Thursday Morning**

|             | Tue, Feb 21 - 6 PM | Wed, Feb 22 - 12 AM       | Wed, Feb 22 - 6 AM                        | Wed, Feb 22 - 12 PM                       | Wed, Feb 22 - 6 PM                        | Thu, Feb 23 - 12 AM         | Thu, Feb 23 - 6 AM          |
|-------------|--------------------|---------------------------|---|---|---|-----------------------------|-----------------------------|
| Chadron     | Chance of rain     | Moderate snow             | Heavy snow<br>Blowing snow                | Heavy snow and<br>blowing snow            | Heavy snow and<br>blowing snow            | Snow Ending<br>Blowing Snow | Lingering travel<br>impacts |
| Alliance    | Chance of rain     | Moderate snow             | Heavy snow<br>Blowing snow                | Heavy snow and<br>blowing snow            | Heavy snow and<br>blowing snow            | Snow Ending<br>Blowing Snow | Lingering travel<br>impacts |
| Scottsbluff | Chance of rain     | Moderate snow             | Heavy snow<br>Blowing snow                | Heavy snow<br>and patchy<br>blowing snow  | Heavy snow and<br>patchy blowing<br>snow  | Snow Ending<br>Blowing Snow | Lingering travel impacts    |
| Bridgeport  | Chance of rain     | Moderate snow             | Heavy snow<br>Blowing snow                | Heavy snow and<br>blowing snow            | Heavy snow and<br>blowing snow            | Snow Ending<br>Blowing Snow | Lingering travel<br>impacts |
| Kimball     | Chance of rain     | Moderate snow             | Moderate<br>Snow<br>Blowing snow          | Moderate snow<br>Blowing snow             | Likely snow and<br>patchy blowing<br>snow | Snow Ending<br>Blowing Snow | Lingering travel<br>impacts |
| Sidney      | Chance of rain     | Light to<br>Moderate snow | Light to<br>Moderate snow<br>Blowing snow | Light to<br>Moderate snow<br>Blowing snow | Light to<br>Moderate snow<br>Blowing snow | Snow Ending<br>Blowing Snow | Lingering travel<br>impacts |



### February 21, 2023 11:50 AM

This outlook depicts timing and magnitude of potential impacts to local travel and infrastructure from snowfall rates and/or amounts, blowing snow, ice, and cold temperatures.

Potential aggravating factors such as time of day, pre-existing conditions, and holiday travel periods are also taken into consideration.

Extreme



# Wind Chill Forecast

Wednesday through Friday Morning

## **Details**

- → This winter storm will bring frigid temperatures to the area Wednesday through Friday morning.
- → High temperatures in the teens and single digits are expected Wednesday and Thursday.
- → Low temperatures Wednesday night/Thursday morning are expected to be in the negative teens.
- → Coldest wind chills expected Wednesday night into Thursday morning. Wind chills less than -25°F are likely.

| no | RR |
|----|----|
|    |    |
|    |    |

| Maximum Temperature Forecast |      |      |      |      |      |             |              |            |                           |                  |  |  |
|------------------------------|------|------|------|------|------|-------------|--------------|------------|---------------------------|------------------|--|--|
|                              | 2/21 | 2/22 | 2/23 | 2/24 | 2/25 | 2/26        | 2/27         | 2/28       |                           |                  |  |  |
|                              | Tue  | Wed  | Thu  | Fri  | Sat  | Sun         | Mon          | Tue        | Maximum                   |                  |  |  |
| Alliance                     | 51   | 24   | 0    | 22   | 37   | 41          | 39           | 42         | 51                        | Alliance         |  |  |
| Chadron                      | 52   | 18   | 1    | 25   | 39   | 44          | 40           | 44         | 52                        | Chadron          |  |  |
| Scottsbluff                  | 53   | 27   | 6    | 28   | 41   | 45          | 42           | 46         | 53                        | Scottsbluff      |  |  |
| Sidney                       | 48   | 32   | 4    | 25   | 39   | 41          | 39           | 43         | 48                        | Sidney           |  |  |
| Cheyenne                     | 51   | 28   | 10   | 31   | 42   | 44          | 40           | 43         | 51                        | Cheyenne         |  |  |
| Douglas                      | 46   | 16   | 4    | 32   | 39   | 42          | 38           | 41         | 46                        | Douglas          |  |  |
| Laramie                      | 42   | 29   | 21   | 31   | 38   | 39          | 33           | 38         | 42                        | Laramie          |  |  |
| Lusk                         | 45   | 14   | -2   | 26   | 37   | 39          | 34           | 39         | 45                        | Lusk             |  |  |
| Rawlins                      | 36   | 23   | 17   | 28   | 32   | 31          | 30           | 32         | 36                        | Rawlins          |  |  |
| Torrington                   | 52   | 25   | 6    | 29   | 42   | 45          | 42           | 47         | 52                        | Torrington       |  |  |
| *Table values in             | °F   |      |      |      |      | Don't see y | our city? Ch | eck out wa | eather.gov/forecastpoints | *Table values in |  |  |

\*\*Created: 10 am MST Tue 2/21/2023

\*\*\*Values are maximums over the period beginning at the time shown

\*\*Created: 10 am MST Tue 2/21/2023 \*\*\*Values are minimums over the period beginning at the time shown

2/21

| Minimum Wind Chill Forecast |           |     |      |     |      |     |      |      |      |     |                   |      |     |                   |   |    |    |         |     |
|-----------------------------|-----------|-----|------|-----|------|-----|------|------|------|-----|-------------------|------|-----|-------------------|---|----|----|---------|-----|
|                             | 2/21 2/22 |     |      |     | 2/23 |     |      | 2/24 |      |     |                   | 2/25 |     |                   |   |    |    |         |     |
|                             | Tu        | е   | Wed  |     |      | Thu |      |      | Fri  |     |                   |      | Sat |                   |   |    |    |         |     |
|                             | 12pm      | 6pm | 12am | 6am | 12pm | 6pm | 12am | 6am  | 12pm | 6pm | 12am 6am 12pm 6pm |      |     | 12am 6am 12pm 6pm |   |    |    | Minimum |     |
| Alliance                    | 39        | 12  | -14  | -22 | -26  | -30 | -35  | -34  | -13  | -22 | -25               | -24  | -4  | 2                 | 0 | 2  | 25 | 12      | -35 |
| Chadron                     | 43        | 4   | -14  | -26 | -27  | -31 | -32  | -31  | -14  | -19 | -20               | -18  | 2   | 9                 | 6 | 8  | 27 | 14      | -32 |
| Scottsbluff                 | 43        | 18  | -8   | -18 | -20  | -24 | -28  | -26  | -7   | -15 | -17               | -14  | 9   | 6                 | 2 | 3  | 29 | 17      | -28 |
| Sidney                      | 38        | 26  | -8   | -18 | -21  | -28 | -33  | -32  | -7   | -16 | -22               | -21  | 3   | 4                 | 0 | 2  | 27 | 15      | -33 |
| Cheyenne                    | 39        | 19  | -10  | -18 | -21  | -30 | -30  | -27  | -2   | -11 | -11               | -8   | 15  | 9                 | 9 | 12 | 30 | 15      | -30 |
| Douglas                     | 31        | 1   | -14  | -25 | -25  | -31 | -41  | -37  | -12  | -19 | -17               | -15  | 12  | 5                 | 3 | 5  | 24 | 10      | -41 |
| Laramie                     | 30        | 20  | -6   | -18 | -22  | -28 | -31  | -23  | 7    | -7  | -6                | 1    | 13  | 5                 | 5 | 6  | 22 | 9       | -31 |
| Lusk                        | 31        | -1  | -19  | -31 | -33  | -39 | -39  | -37  | -17  | -25 | -26               | -19  | 3   | 3                 | 4 | 5  | 22 | 9       | -39 |
| Rawlins                     | 19        | 12  | -9   | -24 | -28  | -34 | -34  | -26  | 0    | 1   | 1                 | 5    | 10  | 3                 | 4 | 6  | 16 | 9       | -34 |
| Torrington                  | 43        | 17  | -11  | -17 | -21  | -28 | -34  | -30  | -7   | -16 | -16               | -13  | 10  | 4                 | 1 | 3  | 28 | 14      | -34 |

\*Table values in °F

\*\*Created: 10 am MST Tue 2/21/2023

\*\*\*Values are minimums over the period beginning at the time shown

### February 21, 2023 11:50 AM

#### **Minimum Temperature Forecast**

| 2/21 | 2/22 | 2/23 | 2/24 | 2/25 | 2/26 | 2/27 | 2/28 |         |
|------|------|------|------|------|------|------|------|---------|
| Tue  | Wed  | Thu  | Fri  | Sat  | Sun  | Mon  | Tue  | Minimum |
| 27   | -7   | -13  | -5   | 15   | 15   | 23   | 21   | -13     |
| 21   | -7   | -12  | -4   | 20   | 17   | 25   | 25   | -12     |
| 31   | -4   | -10  | 1    | 15   | 16   | 25   | 24   | -10     |
| 29   | -5   | -13  | -2   | 13   | 15   | 25   | 23   | -13     |
| 31   | -10  | -16  | 5    | 22   | 21   | 27   | 25   | -16     |
| 18   | -13  | -21  | -1   | 19   | 17   | 19   | 24   | -21     |
| 32   | -10  | -13  | 8    | 19   | 16   | 17   | 17   | -13     |
| 17   | -14  | -18  | -2   | 20   | 17   | 21   | 23   | -18     |
| 26   | -15  | -15  | 14   | 16   | 16   | 19   | 24   | -15     |
| 29   | -8   | -16  | 2    | 15   | 15   | 25   | 23   | -16     |

Don't see your city? Check out weather.gov/forecastpoints

#### Minimum Wind Ohill Foreset

Don't see your city? Check out weather.gov/forecastpoints

### **Additional Resources:**



Latest Version of the Briefing Packet

Latest Updated Hazard Information



**Radar Imagery** 



**Recent Snowfall Reports** 



Live-updating Point Forecast Click on the map to select your location, or use the search bar to type in your city name or coordinates





**NWS Cheyenne Probabilistic** <u>Snow</u>







NWS Winter Safety



# Blizzard Warning

Severe winter weather is expected within the next 12 to 36 hours or is occurring - including whiteout conditions. Do not travel.

take action.

# Winter Storm Warning

Dangerous winter weather is expected within the next 12 to 36 hours or is occurring. Considerable travel problems are expected.

take action.

## Have Questions? Contact Us!



307-772-2468 or 1-800-269-6220





nws.cheyenne@noaa.gov



# Winter Weather Advisory

Potentially dangerous winter weather is expected within the next 12 to 36 hours or is occurring. **Travel difficulties** are expected.

### be aware.

**US National Weather Service Cheyenne**